PROPOSED ABERDEENSHIRE LOCAL DEVELOPMENT PLAN 2020

RESPONSE FORM

As part of the production of the Local Development Plan, a 'Main Issues Report' was published in January 2019. The responses from these consultations have helped to inform the content of the Proposed Local Development Plan ("the Proposed Plan").

The Aberdeenshire Local Development Plan will direct decision-making on land-use planning issues and planning applications in Aberdeenshire for the 10-year period from 2021 to 2031. The Proposed Plan was agreed by Aberdeenshire Council in March 2020 as the settled view of the Council. However, the Proposed Plan will be subjected to an independent examination and is now open for public comment.

This is your opportunity to tell us if anything should be changed in the Proposed Plan, and why.

When writing a response to the Proposed Plan it is important to specifically state the modification(s) that you would wish to see to the Plan.

This is the only remaining opportunity to comment on the Proposed Plan. The reasons for any requested changes will be analysed and reported to Scottish Ministers. They will then appoint a person known as a Reporter to conduct a public examination of the Proposed Plan, focusing particularly on any unresolved issues and the changes sought.

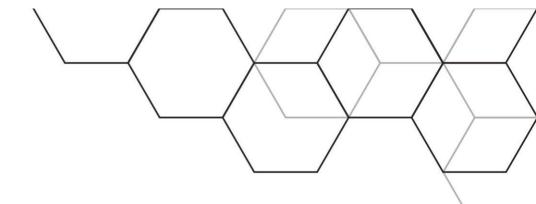
Ministers expect representations (or responses) to be concise (no more than 2000 words) and accompanied by limited supporting documents. It is important to ensure that all of the information that you wish to be considered is submitted during this consultation period as there is no further opportunity to provide information, unless specifically asked.

Please email comments to ldp@aberdeenshire.gov.uk or send this form to reach us by 31 July 2020*.

We recommend that you keep a copy of your representation for your own records.

*UPDATE 16 June 2020: Consultation period was extended from 17 July 2020 for a further two-week period.





ACCESSIBILITY

If you need information from this document in an alternative language or in a Large Print, Easy Read, Braille or BSL, please telephone 01467 536230.

Jeigu pageidaujate šio dokumento kita kalba arba atspausdinto stambiu šriftu, supaprastinta kalba, parašyta Brailio raštu arba britų gestų kalba, prašome skambinti 01467 536230.

Dacă aveți nevoie de informații din acest document într-o altă limbă sau într-un format cu scrisul mare, ușor de citit, tipar pentru nevăzători sau în limbajul semnelor, vă rugăm să telefonați la 01467 536230.

Jeśli potrzebowali będą Państwo informacji z niniejszego dokumentu w innym języku, pisanych dużą czcionką, w wersji łatwej do czytania, w alfabecie Braille'a lub w brytyjskim języku migowym, proszę o telefoniczny kontakt na numer 01467 536230.

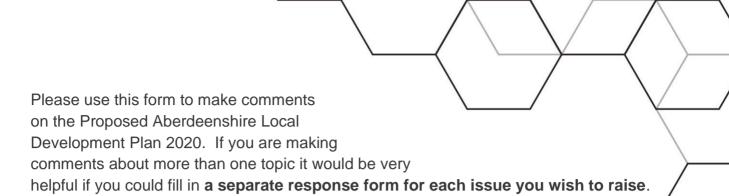
Ja jums nepieciešama šai dokumentā sniegtā informācija kādā citā valodā vai lielā drukā, viegli lasāmā tekstā, Braila rakstā vai BSL (britu zīmju valodā), lūdzu, zvaniet uz 01467 536230.

Aberdeenshire Local Development Plan Woodhill House, Westburn Road, Aberdeen, AB16 5GB

Tel: 01467 536230

Email: Idp@aberdeenshire.gov.uk
Web: www.aberdeenshire.gov.uk/Idp
Follow us on Twitter @ShireLDP

If you wish to contact one of the area planning offices, please call 01467 534333 and ask for the relevant planning office or email planning@aberdeenshire.gov.uk.



Please email or send the form to reach us by 31 July 2020 at the following address:

Post: Planning Policy Team, Infrastructures Services Aberdeenshire Council, Woodhill House, Westburn Road, ABERDEEN, AB16 5GB

Email: ldp@aberdeenshire.gov.uk

Please refer to our **Privacy Notice** at the end of this form for details of your rights under the Data Protection Act.

YOUR DETAILS

Title:	Mr			
First Name:	Craig			
Surname:	Fotheringham			
Date:	July 2020			
Postal Address:	Bancon Homes,			
Postcode:				
Telephone Number:				
Email:				
Are you happy to receive future correspondence only by email? Yes ⊠ No □ Are you responding on behalf of another person? Yes □ No ⊠				
If yes who are you representing?				
□ Tick the box if you would like to subscribe to the Aberdeenshire LDP eNewsletter:				
An acknowledgement will be sent to this address soon after the close of consultation				

YOUR COMMENTS

Please provide us with your comments below. We will summarise comments and in our analysis will consider every point that is made. Once we have done this we will write back to you with Aberdeenshire Council's views on the submissions made. We will publish your name as the author of the comment, but will not make your address public.

Modification that you wish to see (please make specific reference to the section of the Proposed Plan you wish to see modified if possible, for example Section 9, paragraph E1.1):

Objection to non-allocation of Site MR040 (Tillynarb), Banchory.

Site should be allocated for 50 units.

Reason for change:

A representation was made by Bancon Homes in support of the allocation of MR040 at the MIR stage of the Aberdeenshire LDP (2021), however the site was not preferred for allocation.

We continue to believe that the site is appropriate for allocation for housing. Banchory is a key settlement within the identified Local Growth and Diversification part of the Aberdeen housing market area (AHMA). It continued to sustain a good level of housing completions throughout challenging market conditions in the previous decade and as a location of choice for homeowners, should continue to be supported.

Ongoing construction and strong take up of new housing (both private and affordable) within the Oaklands and Lochside of Leys areas of the town, alongside a range of leisure, retail and commercial development supports the continued expansion of Banchory as a town with more to offer than just as a dormitory town.

There is a continued underdelivery of allocated sites across Aberdeenshire, and as a town which has continued to be a location of choice for residents Banchory offers the prospect of a much better reliance on the delivery of new homes in line with projections.

In terms of housing land allocations, despite the position taken in the Proposed Plan (Appendix 6 Housing Land Allocations) we contend that there remains a housing land shortfall within the Aberdeen Housing Market Area (HMA). A surplus of 80 units is identified in the LDP in response to the SDP Housing Supply Allowance.

However, Homes for Scotland, analyse the housing land supply within the Aberdeen HMA as being short by c.483 units (a difference of 563 units where sites are considered to be constrained or non-effective). Worryingly, there are a number of sites where the bid or previous allocation has been increased by Aberdeenshire Council (in total 287 units) including some sites where this is seemingly without request, where there is no evidence of housebuilder involvement or the site is not evidently in effective ownership.

802 units within Aberdeenshire Council's analysis of housing land supply are from sites of 50 units or below. It is contended therefore that there is significant risk of a housing land shortfall as measured against the SDP Allowance, and this site would be effective in meeting that shortfall.

In addition, whilst not lying within the same area of Aberdeenshire but nonetheless in the Aberdeen Housing Market Area (AHMA), representations have been made previously by Bancon Homes regarding the continued under-delivery of housing at Chapeltown of Elsick. We do not object to the principle of this allocation, but continue to request that Aberdeenshire Council recognise (1) the significant proportion of the effective land supply within the AHMA that Chapeltown constitutes and (2) the number of completions arising from Chapeltown continues to be well below those envisaged in either the 2012 or 2017 LDP's.

In terms of the first point above, Appendix 6 of the Proposed Plan identifies a total housing land supply for the Aberdeen to Laurencekirk SGA of 6,030 homes. Chapeltown is allocated for a total of 4,045 homes, with only 164 delivered as of Jan 2019 (Housing Land Audit 2019). This leaves 3,881 homes remaining, constituting 64% of the total effective housing land supply for this SGA.

In relation to the second point, the delivery of 164 units since commencement in 2015 equates to a build rate of approx. 40 units per annum. Extrapolating this out, even at a more generous 60-80 units per annum, would leave a completion total of only 1,184 units by 2031. This would leave 2,861 units undelivered during the plan period.

This further throws into focus the risks associated with Aberdeenshire Council's assessment of effective land supply, and that without further allocations, the delivery of homes across the AHMA will be well below that required by current and prospective residents.

The land at Tillynarb is bounded on all sides by woodland, and yet is well related to the existing settlement.

The site meets the criteria of an effective site on the basis of meeting all the tests in PAN2/2010 - ownership, physical, contamination, deficit funding, marketability, infrastructure and land use. With recent Scottish Water investment in Banchory increasing the water supply and drainage capacity, this puts the settlement in a better position than others to bring forward effective sites.

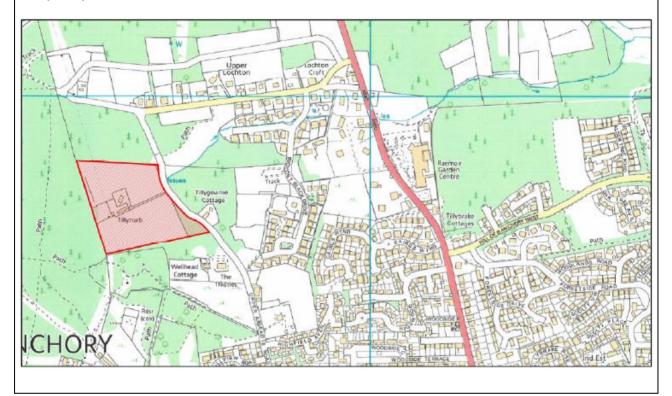
There were various specific points made in the MIR regarding why this site was not prospectively allocated, and these again are challenged as follows:

For both this site and the adjacent MR041 (Upper Arbeadie), waste water and education constraints are noted, however both primary and secondary school roll forecasts indicate ongoing spare capacity. Scottish Water are underway with a growth project, which will be fully complete by the time the LDP is adopted.

Assumptions are also made that development of the site would result in loss or damage to woodland, however we contend that development could be contained within the woodland setting and in particular having regard to the TPO at Arbeadie (MR041) approved during 2019. Retention of the woodland would satisfy the requirement in the plan for up to 40% open space provision and would ensure any development sat well within its context.

Again, contrary to the assertion in the MIR analysis, the site is not isolated, but rather sits within a context in this part of Banchory of a lower density spread of nearby dwellings and the woodland surrounding the site would allow it to square-off this corner of Banchory well.

As such, we contend that this site should be allocated for 50 units and indeed is well-placed having regard to the criteria defining an effective site and lying within an area which continues to be well sought-after by new residents offering surety of delivery within the plan period.



PRIVACY NOTICE



LOCAL DEVELOPMENT PLAN PUBLIC COMMENT

The Data Controller of the information being collected is Aberdeenshire Council.

The Data Protection Officer can be contacted at Town House, 34 Low Street, Banff, AB45 1AY.

Email: dataprotection@aberdeenshire.gov.uk

Your information is being collected to use for the following purposes:

 To provide public comment on the Aberdeenshire Local Development Plan. The data on the form will be used to inform Scottish Ministers and individual(s) appointed to examine the Proposed Local Development Plan 2020. It will inform the content of the Aberdeenshire Local Development Plan 2021.

Your information is:

	Being collected by Aberdeenshire Council	X
ı		

The Legal Basis for collecting the information is:

Personal Data	
Legal Obligations	X

Where the Legal Basis for processing is either Performance of a Contract or Legal Obligation, please note the following consequences of failure to provide the information:

It is a Statutory Obligation under Section 18 of the Town and Country (Scotland) Act 1997, as amended, for Aberdeenshire Council to prepare and publish a Proposed Local Development plan on which representations must be made to the planning authority within a prescribed period of time. Failure to provide details requested in the 'Your Details' section of this form will result in Aberdeenshire Council being unable to accept your representation.

Your information will be shared with the following recipients or categories of recipient:

Members of the public are being given this final opportunity to comment on the Proposed Aberdeenshire Local Development Plan. The reasons for any changes that the Council receives will be analysed and reported to Scottish Ministers. They will then appoint a person to conduct a public examination of the Proposed Plan, focusing particularly on the unresolved issues raised and the changes sought.

Your name and respondent identification number (provided to you by Aberdeenshire Council on receipt of your

submission) will be published alongside a copy of your completed response on the Proposed Local Development Plan website (contact details and information that is deemed commercially sensitive will not be made available to the public).

In accordance with Regulation 22 of the Town and Country (Development Planning) (Scotland) Regulations 2008 where the appointed person determines that further representations should be made or further information should be provided by any person in connection with the examination of the Proposed Plan the appointed person may by notice request that person to make such further representations or to provide such further information.

Your information will be transferred to or stored in the following countries and the following safeguards are in place:

Not applicable.

The retention period for the data is:

Aberdeenshire Council will only keep your personal data for as long as is needed. Aberdeenshire Council will retain your response and personal data for a retention period of 5 years from the date upon which it was collected. After 5 years Aberdeenshire Council will review whether it is necessary to continue to retain your information for a longer period. A redacted copy of your submission will be retained for 5 years beyond the life of the Local Development Plan 2021, possibly until 2037.

The following automated decision-making, including profiling, will be undertaken:

Not applicable.

Please note that you have the following rights:

- to withdraw consent at any time, where the Legal Basis specified above is Consent;
- to lodge a complaint with the Information Commissioner's Office (after raising the issue with the Data Protection Officer first);
- to request access to your personal data;
- to data portability, where the legal basis specified above is:
 - (i) Consent; or
 - (ii) Performance of a Contract;
- to request rectification or erasure of your personal data, as so far as the legislation permits.

